

Leon County Department of Development Support and Environmental Management

Street Naming Notification Information for Leon County And The City of Tallahassee, FL.

March 2020 through September 2020





Leon County Department of Development Support and Environmental Management



DATE: October 2020

TO: Distribution List

FROM: Lisa Scott, LC/Addressing Program Coordinator

<u>SUBJECT:</u> Street Name Communications for Leon County and the City of

Tallahassee Florida from March THROUGH September 2020

The Department of Development Support and Environmental Management has approved this information packet for both Leon County and the City of Tallahassee. A location map of each street has also been included for reference.

Leon County New Street Name Notice

Fallschase Residential - A Public Subdivision:

In Township and Section 11-26 1N, 1E. Phase I through III (Replat). Street alignments approved for the original plat have since been modified and approved for realignment under the replat review process at DSEM. However, please note that the new streets are not yet constructed as shown in the map.

However, please note that the new streets are not yet constructed as shown in the attached map.

- 1. Fallschase Pkwy with an address range of 100-400.
- 2. Ursuline St with an address range of 224-281.
- 3. Duhon St with an address range of 3700 3765.
- 4. Bienville Pl with an address range of 300 398.
- 5. Loyola St with an address range of 4200 4242.
- 6. Rampart Dr with an address range of 4000 4160.
- 7. Benoit Cir with an address range of 240-281.
- 8. Tulane Way with an address range of 460 490.

"Loma Farm Way" - Not Located in a Recorded Subdivision – In Township and Section 14-22, 2N 1E. The road is private and paved with an address range of 6400-6422.

Leon County Rescinded Street Notice

Nine Oaks Way – In Township and Section 16-20, 2N 3E - This road no longer meets street naming criteria and has been rescinded effective immediately. Please update your tracking systems.

Leon County Subdivision Renaming Notice

In Township and Section 14-22, 2N 1E - The Subdivision name of "*Bannerman Residential*" has been renamed to "*Bannerman Commons Subdivision*". This renaming was approved through the Minor Modifications process and will be re-plated to reflect the subdivision name change which will take effect immediately. All previously approved street names within this subdivision are true and correct to the originally recorded plat.

1



For street address ranges or for additional information contact the City of Tallahassee Growth Management Department at (850) 891-7100 or via email:

<u>Addressing@talgov.com</u>

Canopy (FKA Welaunee) A Public Subdivision — In Township and Section 11-15, 1N 1E. The following streets have been approved for buildout:

- 1. Education Way
- 2. Fontana St.
- 3. Mews Lndg.
- 4. Blue Blossom Trl.

Cambridge Parc - A Public Subdivision – In Township and Section 14-33, 2N 1E. The following streets have been approved for buildout:

- 1. Michel Boulos St.
- 2. Greta Boulos St.
- 3. Roger Boulos St.
- 4. George Boulos St.

Southwood – A **Public Subdivision** – In Township and Section 31-10, 1S 1E. The following streets have been approved for buildout.

Southwood - LSF-3:

Maple Leaf Way Crimson Clover Way Mystic Pl.

Biltmore Ave:

Pipit Rd.

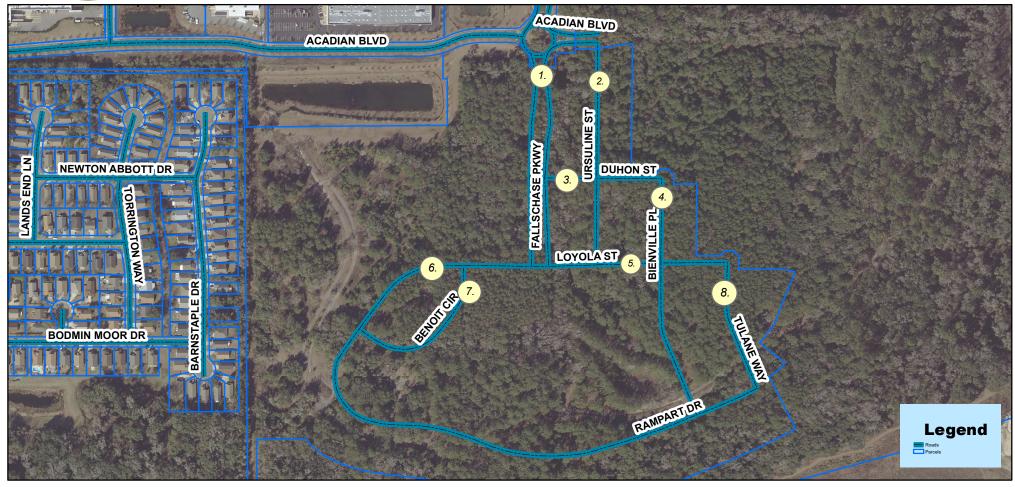
HHO:

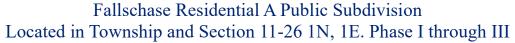
Poets Trl




New Street Name Notification Map for Leon County FL.

Leon County Department of Development Support and Environmental Management Addressing Unit







Street alignments approved for the original plat have since been modified and approved for realignment under the replat review process. However, please note that the new streets are not yet constructed as shown in the map.



2. Ursuline St 224 - 281

3. Duhon St - 3700 - 3765

4. Bienville Pl - 300 - 398

5. Loyola St. 4200-4242

6. Rampart Dr. 4000 - 4160

7. Benoit Cir. 240 - 281

8. Tulane Way 460 - 490





TE: This product has been completed from the most accurate source data from Leon County, the City of Tallahassee, and the Leon County Property Appraisar's Office. However, this product is for reference purposes only and is not to be construed as legal document or survey instrument. Any reliance on the information contained herein is at the user's own risk. Leon County, the City of Tallahassee, and the Leon County for Organization of the County of



New Street Name Notification Map Leon County FL.

Leon County Addressing Unit
Department of Development Support and Environmental Management





Legend

EASMENT TYPE



"LOMA FARM WAY"
The road is private and paved.
With an address range of 6400-6422.

Contact the Leon County P/W Sign Shop Division for street sign placement. For additional information call (850) 606-1400.



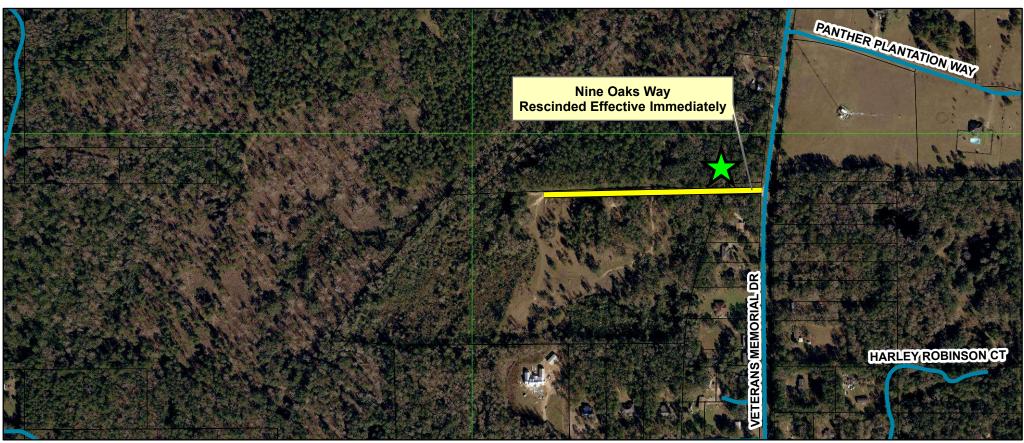


TE: This product has been compiled from the most accurate source data from Lean County, the City of milantasses, and the Lean County from Cypt Appraiser's Office. However, this product is for reference purposes only and is not be construed as legal document or survey instrument. Any reliance on the information contained herein is at the user's own risk. Lean County, the City of Tallahassee, and the Lean County Properly Appraiser's Office assume no responsibility for any use of the information contained herein or any loss resulting therefore.



Rescinded Street Name Notification Map for Leon County FL.

Leon County Addressing Unit
Department of Development Support and Environmental Management







In Township and Section 16-20, 2N 3E. Nine Oaks Way

This road no longer meets street naming criteria and is now officially rescinded effective immediately. Please update your tracking systems.

Note: The address of 13627 Nine Oaks Way has been changed to 6992 Veterans Memorial Dr.





It: In sproud has been compiled from the most accurate source data from Leon County, the City of Illahamsee, and the Leon County Property Appraiser's Office. However, this product is for reference purposes only and is not to be construed as a legisl document or survey instrument. Any reliance on the information contained herein is at the user's own risk. Leon County, the City of Taillahassee, and the Leon County Property Appraiser's Office assume no responsibility for any use of the information contained herein or any loss resulting therefrom.



Subdivision Renaming Clarification Map for Leon County FL.

Leon County Addressing Unit
Department of Development Support and Environmental Management







TE: This product has been compled from the most accurate source data from Leon County, the City of Islahassee, and the Leon County Property Appraiser's Office. However, this product is for reference purposes only and a not to be constitude as legal document or survey instrument. Any relatance on the information contained herein is at the user's own risk. Leon County, the City of Tallahassee, and the Leon County (Property) Appraiser's Office assume no responsibility for any use of the information contained herein or any loss resulting thereform. Located in Township and Section 14-22, 2N 1E

The Subdivision Name of "Bannerman Residential" has been renamed to

"Bannerman Commons Subdivision

(approved through the Minor Modifications Replat process).

This subdivision name change is: Effective immediately.

Drawn by Leon County Addressing Staff August, 2020

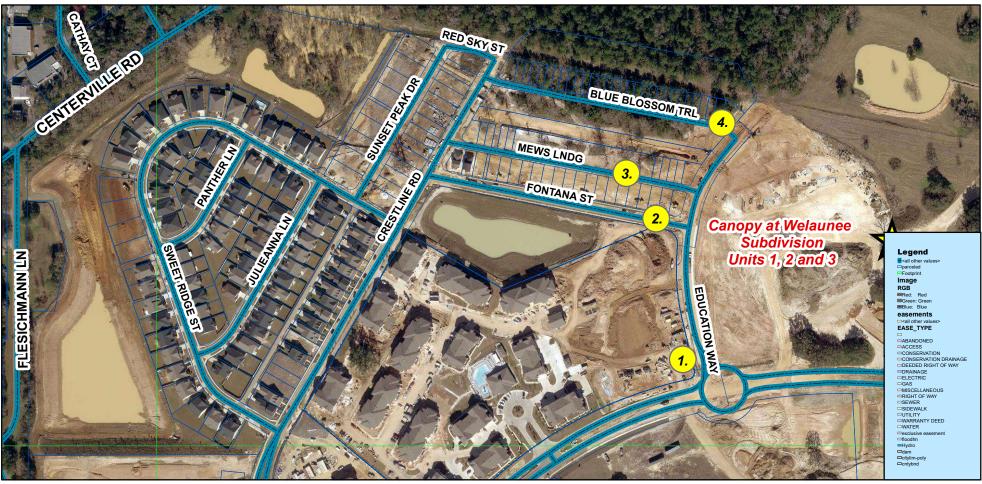
> 2nd Floor 435 N. Macomb St. Tallahassee, FL 3230.

Phone: (850) 606-1300 Fax:(850) 606-1301

All previously approved street names within this subdivision are true and correct to the originally recorded plat.



Leon County Addressing Unit
Department of Development Support and Environmental Management





Canopy (A.K.A Welaunee) A Public Subdivision Unit 3 Located in Township and Section 11-15, 1N 1E. All streets are public and paved.

- 1. Education Way the segment between Welaunee Blvd and Blue Blossom Trl has been approved for buildout.
- 2. Fontana St approved for buildout.
- 3. Mews Lndg approved for buildout.
- 4. Blue Blossom Trl approved for buildout.

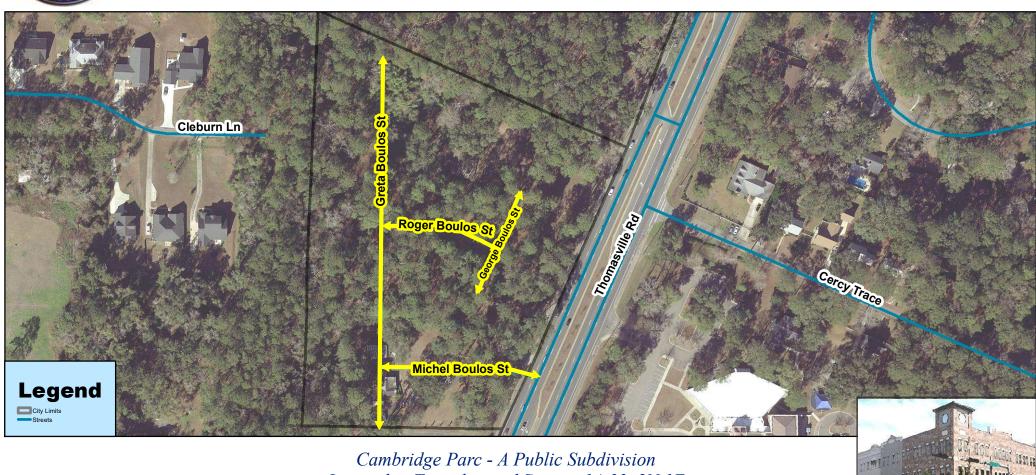




TE: This product has been compiled from the most accurate source data from Leon County, the City of Indianases, and the Leon County Procept y Appriser's Office. However, this product is for reference purposes only and is not to be construed as a legal document or survey instrument. Any retinance on the information contained herein is at the user's own risk. Leon County, the City of Talliahasses, and the Leon County Property Appriser's Office assume no responsibility for any use of the information contained herein or any loss resulting thereform.



Leon County Addressing Unit Department of Development Support and Environmental Management







TE: This product has been compiled from the most accurate source data from Leon County, the City of Tallahassee, and the Leon County Property from Leon County, the City of Tallahassee, and the Leon County Property Appraiser's Office. However, this product is for reference purposes only and is not to be construed as a legal document or survey instrument. Any reliance on the information contained herein is at the user's own risk. Leon County, the City of Tallahassee, and the Leon County Property Appraiser's Office assume no responsibility for any use of the information contained herein or any loss resulting therefrom. Located in Township and Section 14-33, 2N 1E

- 1. Greta Boulos St
- 2. George Boulos St
- 3. Michel Boulos St
- 4. Roger Boulos St

All streets are public and paved for street address ranges contact the COT Growth Management Dept at (850) 891-7100

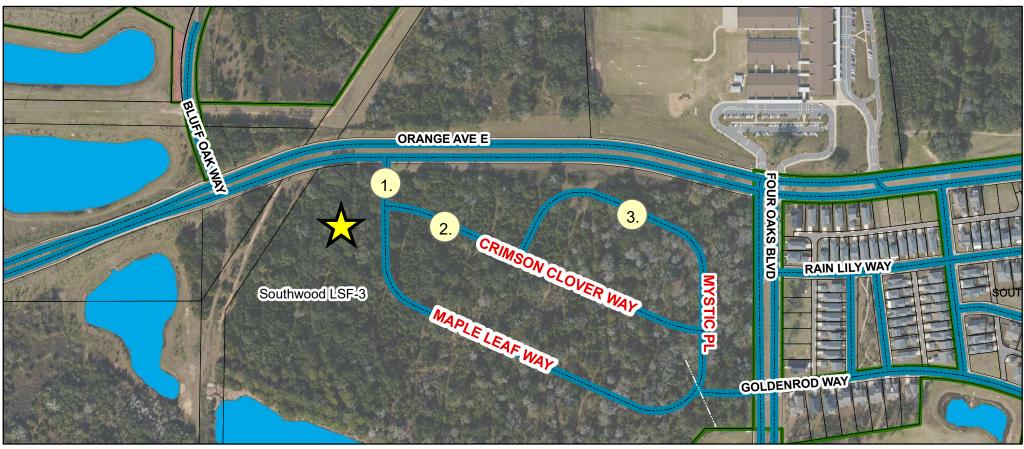


Renaissance Center 2nd Floor 435 N. Macomb St. Tallahassee, FL 3230. Phone: (850) 606-1300 Fax:(850) 606-1301



Southwood A Public Subdivision The City of Tallahassee New Street Name Location Map

Leon County Addressing Unit
Department of Development Support and Environmental Management





Legend

ABANDONED

Parcels
City Limits
EASMENT TYPE

ACCESS

Southwood LSF-3 - Located in Township and Section 31-10, 1S 1E



- 2. Crimson Clover Way
- 3. Mystic Pl.

Note: Goldenrod Way is a continuation roadway.

For address ranges contact the City of Tallahassee Growth Management at (850) 891-7100





TE. This product has been compiled from the most accurate accura data from Lean County the City of Tallassees and the Lean County Program (and the City of Tallassees and the Lean County Program (and in not be construed as a legal accument or surply instrument. Any reliance on the information contained herein is at the user's own mich. Any county of the county of t



Leon County Addressing Unit
Department of Development Support and Environmental Management





Leon County Department of Development Support and Environmental Management Addressing Unit Renaissance Center - 2nd Floor 435 N. Macomb Street Tallahassee, FL 32301 Phone: (850) 606-1300 Fax: (850) 606-1301

Date Drawn: August 2020



Southwood HHO - A Public Subdivision In Township and Section 31-22, 1S 1E.

Poets Trl - street is public and paved.

For street address ranges contact the City of Tallahassee Growth Management at (850) 891-7100.





TE: This product has been complied from the most accurate source data from Leon County, the City of Tailhassee, and the Leon County Property Appraiser's Office. However, this product is for reference purposes only and is not to be construed as a legal document or survey instrument. Also releases on the information contained herein is at the user's own risk. Leon County, the City of Tailhassees, and the Leon County the City of Tailhassees, and the Leon County the City of Tailhassees, and the City o



Leon County Addressing Unit
Department of Development Support and Environmental Management







Southwood at Biltmore Ave - A Public Subdivision In Township and Section 31-22, 1S 1E Pipit Rd.

For the street address range contact City of Tallahassee Growth Management at (850) 891-7100





tron Leon County, the City of Talahassee, and the Leon County Property Appraiser's Office. However, this product is for reference purposes only and is not to be construed as a legal document or survey instrument. Any reliance on the information contained herein is at the user's own risk. Leon County, the City of Talahassees, and the Leon County Property Appraiser's Office assume no responsibility for any use of the information contained herein or any loss resulting therefrom.